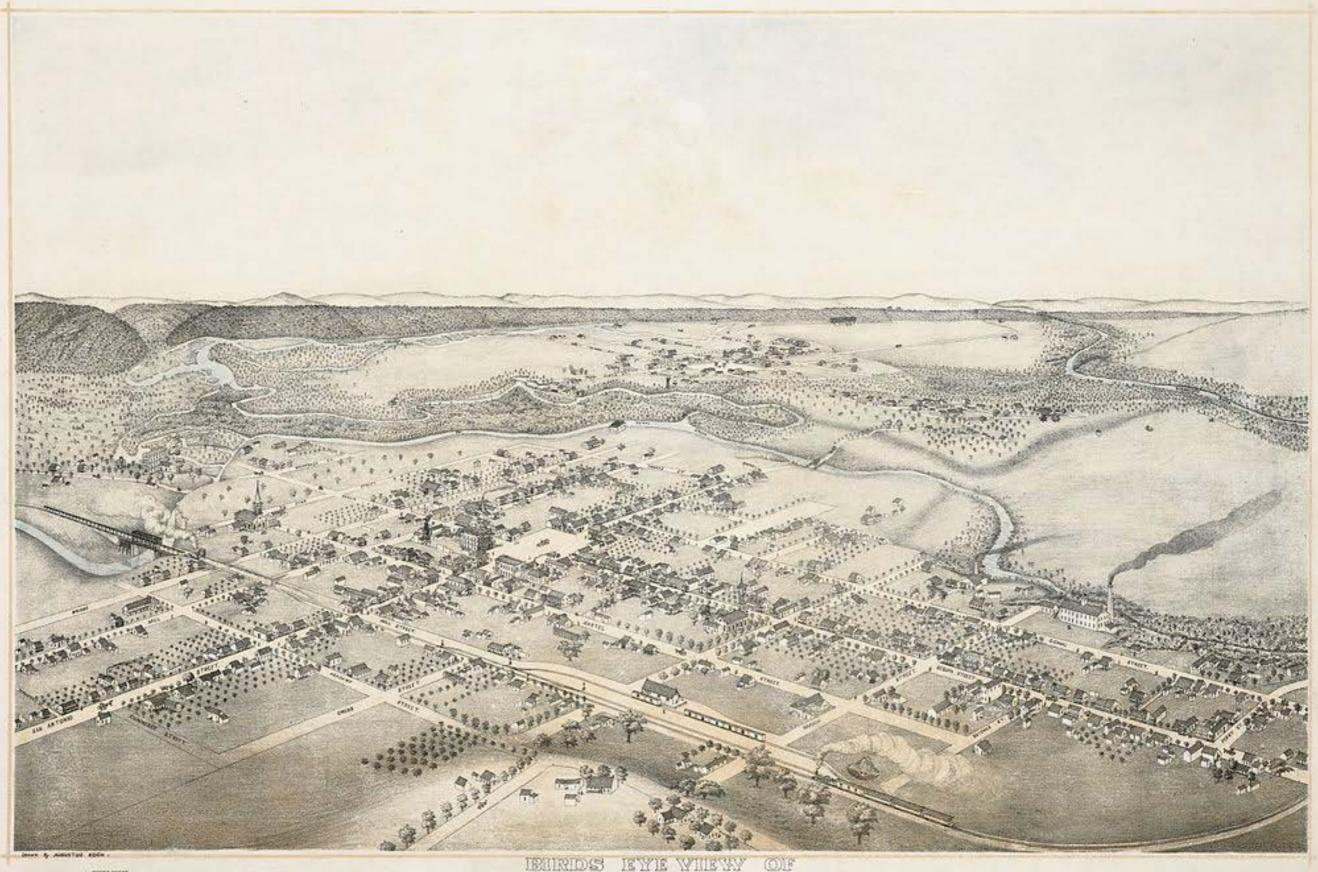
New Braunfels Growth & Development

Garry Ford, Jr., P.E., PTOE City Engineer City of New Braunfels



COCKY MODEL COCKYY PRODUK COCKYY PRODUK

BIRAUNIFIELLS


COMAL COUNTY TEXAS

MIEW

A GREEKE PROPERTURY COURSES. IN COLUMN CATHOLIC COURSES. IN COLUMN PROPERTURY COURSES. In INCRESSIONAL DOCUMENTS OF CONTRACTOR AND ARRESTS AND ADDRESS OF A PARTY OF


Overview

- * Growth
 - Development
 - Transportation
 - Water
- Challenges
- Addressing the Growth,
 Development and Challenges



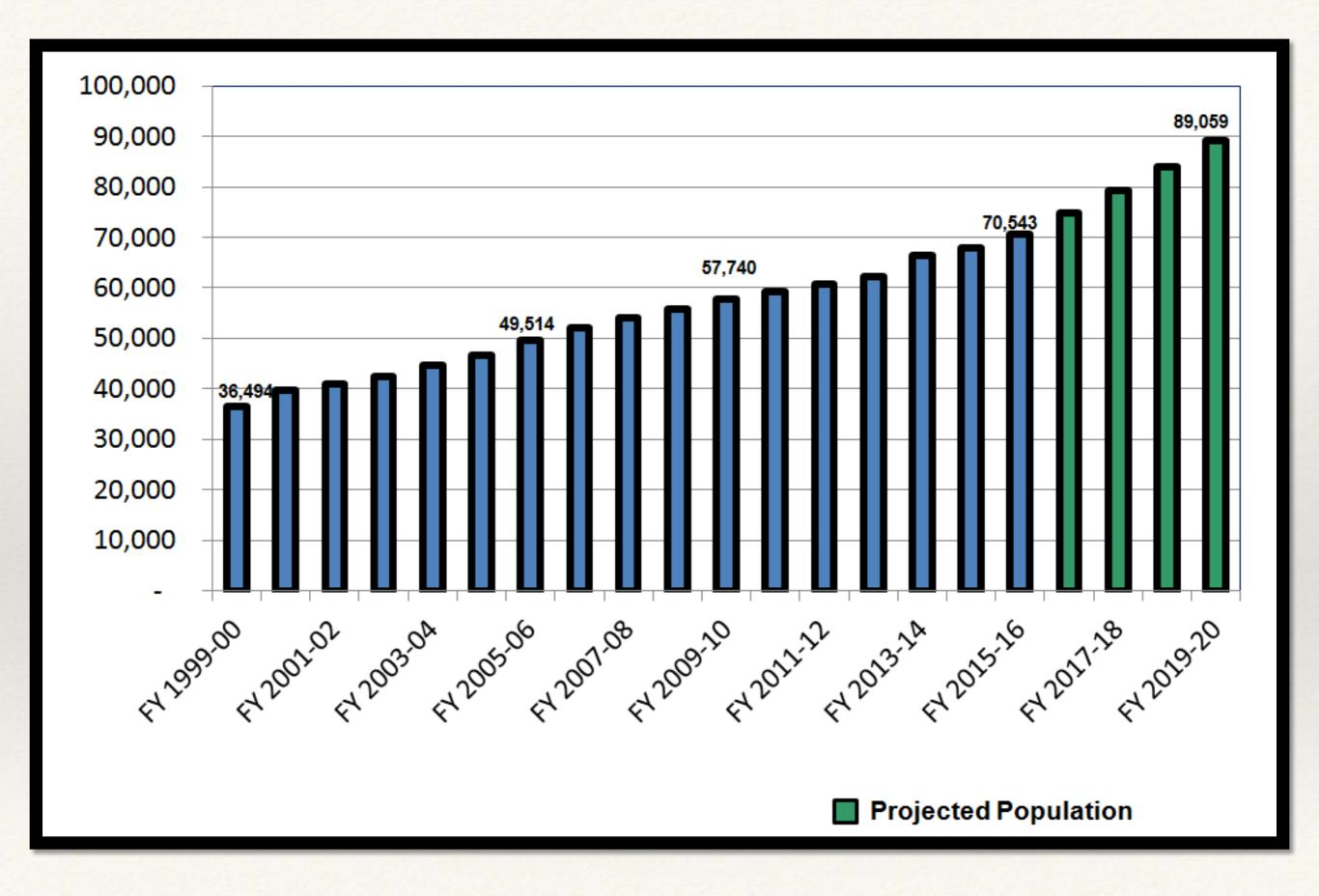
City of New Braunfels

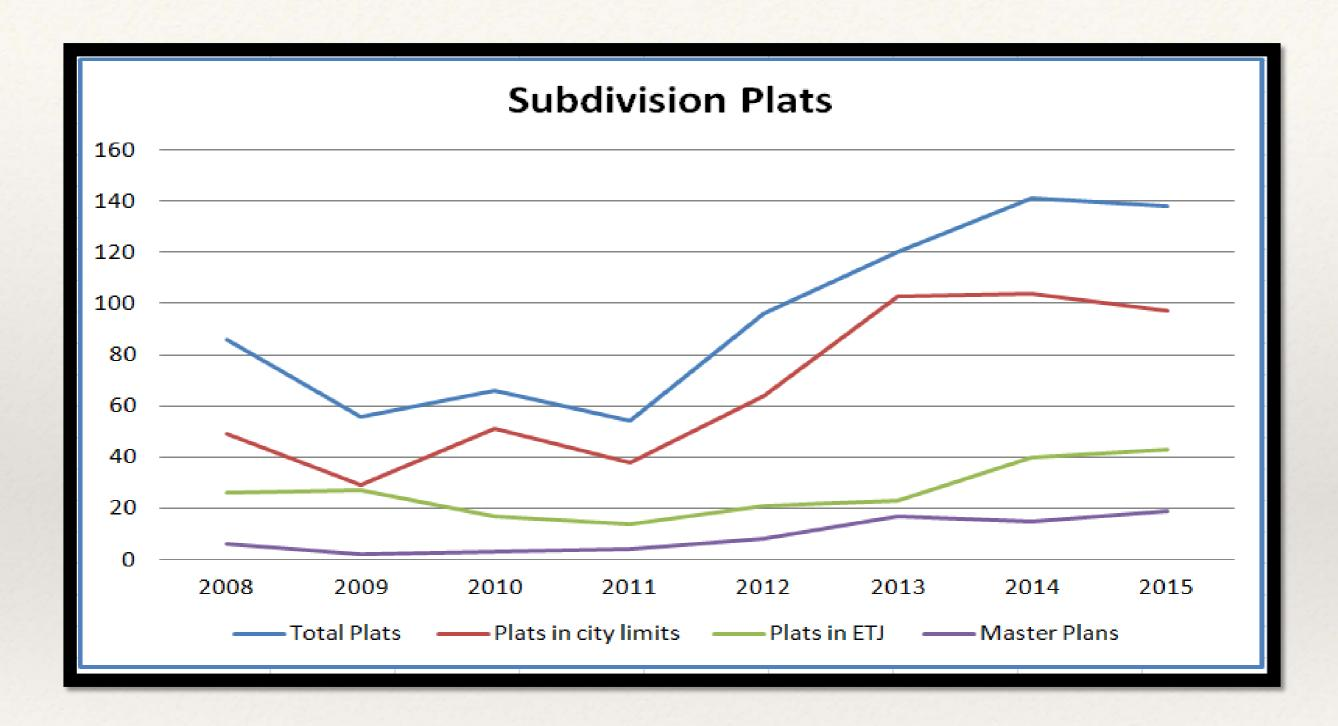
- Schlitterbahn
- Historic Gruene
- Comal and Guadalupe Rivers
- Landa Park
- German festivals
 - Wassailfest (December)
 - Wein & Saengerest (May)
 - Wurstfest (November)

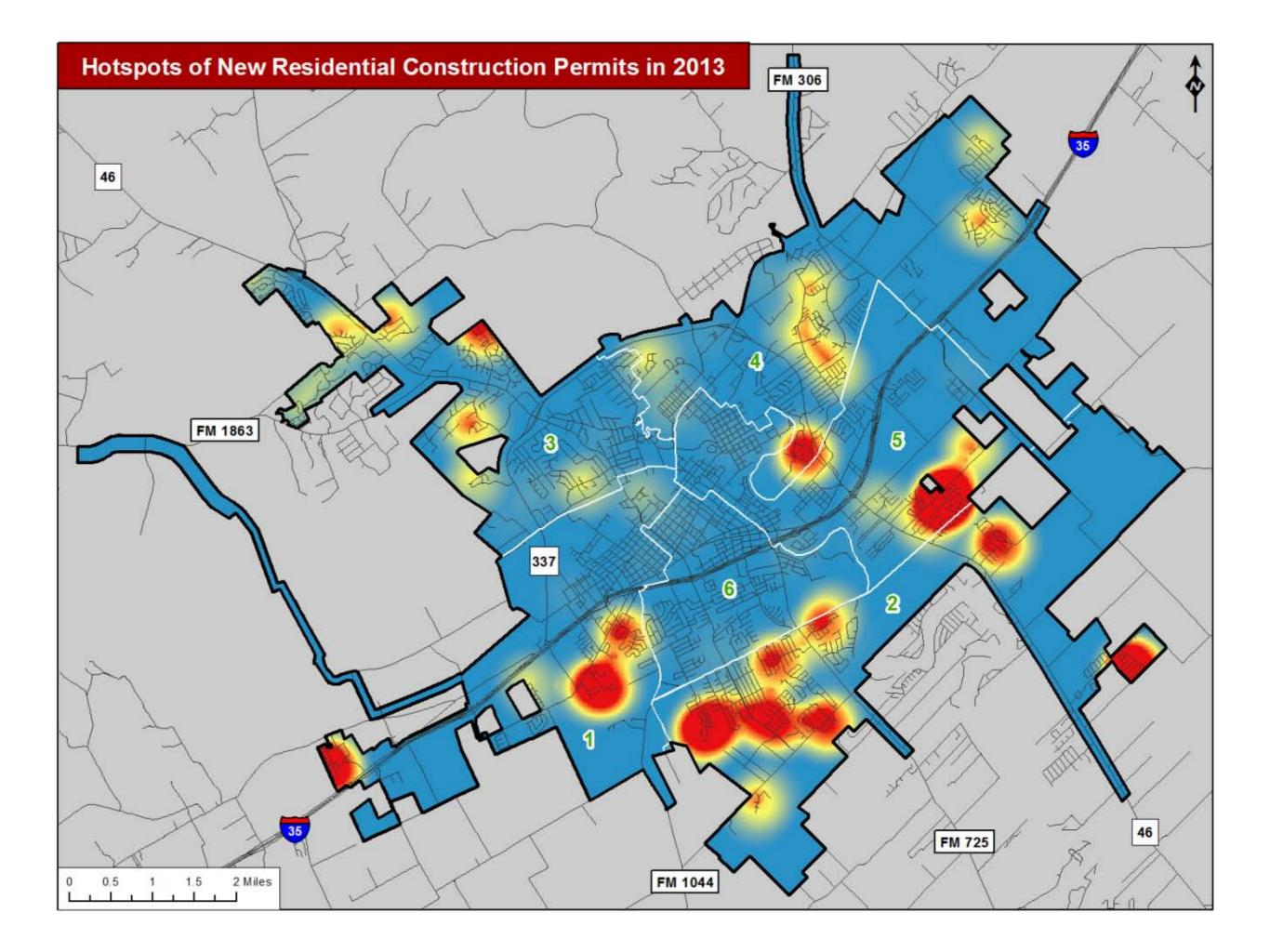


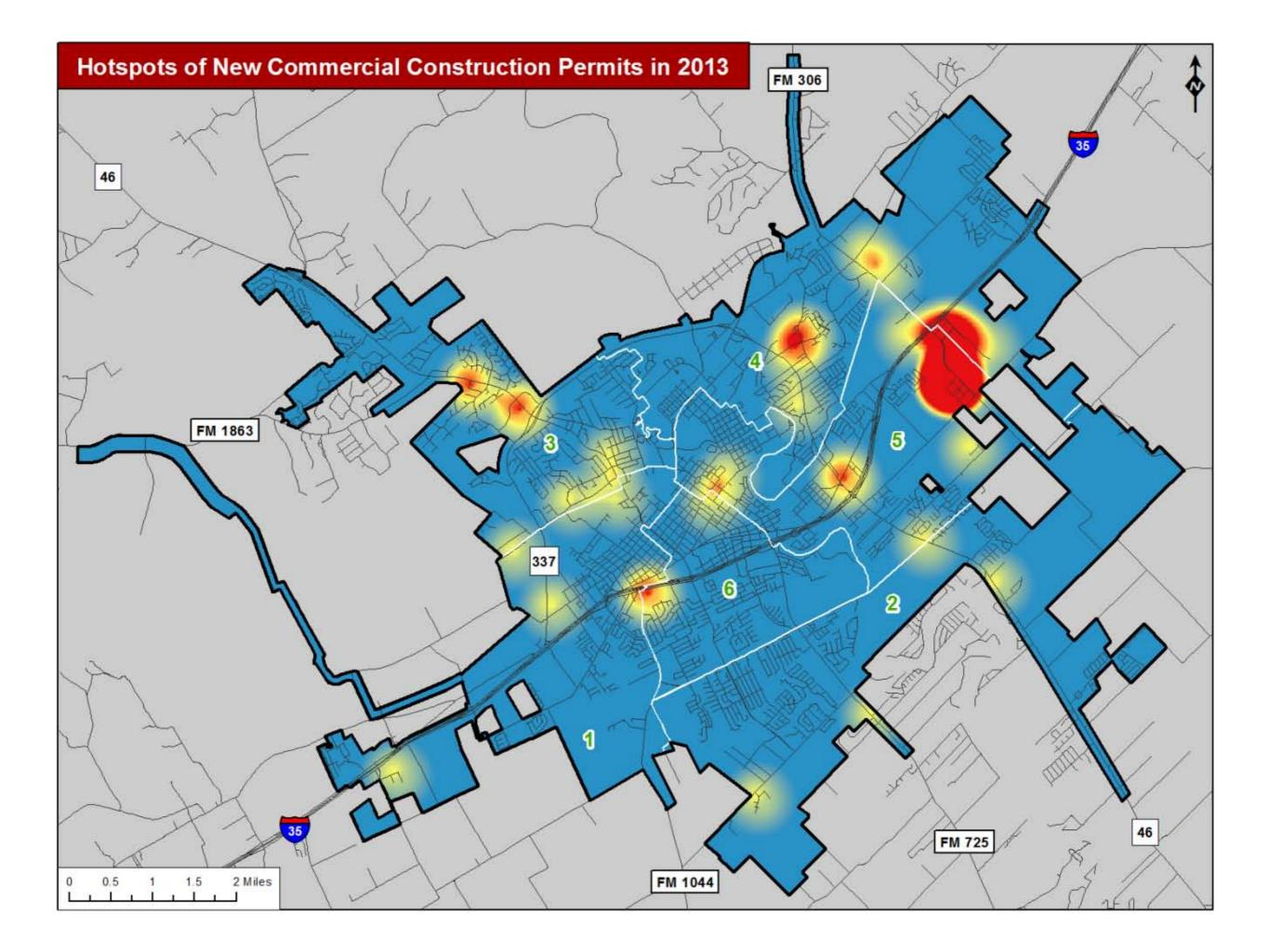
Fast Growing Community

- Population of 36,500 (2000)
- Population of 63,000 (2013)
- Population of 70,500 (2016)
- 2nd fastest growing city in U.S. (2014-2015)










I-35 Growth

- General traffic increase
 - Growth in nearby cities (all directions)
- Housing growth between
 San Antonio & New Braunfels
 - Location & affordability
 - Represents all markets
- Regional and local truck traffic




I-35 & LP 337/Rueckle Rd

- Pilot truck stop/quarry west
- Housing development east
- Route to SH 46 west and to Landa Street
- Intersection delays



I-35 & Walnut Ave

- Commercial at I-35
 - Walmart
 - * HEB
 - Fast food/gas
 - Other commercial
- Issues include intersection delays and access management
- City Walnut Avenue project




I-35 & Seguin Ave

- Gateway to Historic Downtown, Landa Park, Comal River, Schlitterbahn, Wurstfest
- Housing development east
- Traffic issues:
 - Limited interchange capacity
 - Signal operations



I-35 & SH 46

- Traffic increase between Seguin and New Braunfels
- Housing development east
- Traffic issues:
 - Closely spaced intersections
 - Heavy truck traffic
 - Access management



I-35 & FM 306/Creekside Xing


- Tremendous growth area
 - Creekside development
 - Buc-ee's
 - Hospital & medical facilities
 - HEB & Future In-N-Out
- Gruene & Canyon Lake traffic





I-35 & Conrads Ln/Kohlenberg Rd

- TA Truck Stop
- Housing development west
- New DPS driver license facility
- Heavy truck traffic and limited capacity (jug-handles)
- Future General Land Office Mixed-use development











exas North

Loop 337

- Veramendi development
 - 2,400 acre master plan development
 - 12,000-15,000 more people in 25 years
 - * 130,000+ trips
- Roadway Improvements
 - \$45 Million project
 - Two-lane, undivided road to four-lane, divided road
 - Anticipate start late 2017/early 2018

VERAMENDI MASTER PLAN

Veramendi Development

- Stormwater commitments
 - Regional dam facility
 - Financial contribution to additional drainage project
 - Water quality requirements (EARZ)
- Parks, trails and open spaces
- Pedestrian and bicycle mobility
- Financial participation to Loop 337 improvements

Challenges

- Traffic congestion
- Managing growth demands
 - Plats, permits and subdivisions
 - More citizens = more complaints
- Limited and outdated standards
- New staff following established rules
- Drainage and water quality issues



More Challenges

- Population growth requires new regulatory requirements:
 - Municipal Separate Storm Sewer System (MS4)
 - 40+ Traffic Signals from TxDOT
- Limited funding
- Staff levels remain the essentially unchanged
- Changes require staff time, education, challenges, permission, justification, ...

Addressing Development

- Improved agency coordination
 - Counties, utilities, TxDOT
- Improved review and inspection process
 - Streamline minimize layers
 - Consistency reviews, inspections, process
 - Talented and established staff
- Third-party assistance when needed
- Push changes through the process

Changes

* MS4

- Developed Minimum Control Measures
- City staff inspecting and keeping records of large sites
- Developing illicit discharge ordinances
- Drainage Criteria Manual Update
 - Started in 2010... finished in 2016
 - Detention and rainfall intensities updated early
 - General update and clean up (July 2016)
 - Water quality requirements (January 2017)

Addressing Growth

- 2013 Bond Projects
 - Street Improvements (\$37.5M)
 - Drainage Improvements (\$24.5M)
- TxDOT Projects
 - Loop 337, FM 1101, FM 306, SH 46, Signals
- Alamo Area MPO Transportation Alternatives Projects
 - Landa St Pedestrian & Bike Improvements,
 Westside Area Pedestrian Improvements
- Comprehensive Plan Update

Summary

- Growth, development, more growth, more development
- Many challenges and limited resources
- Address challenges by changing and improving process
- Address growth by funding and successfully implementing key projects

Smart Growth Workshop

Questions?

Garry Ford, Jr., P.E, PTOE City Engineer City of New Braunfels gford@nbtexas.org (830) 221-4020